

On Our Way Down the Calder & Hebble

L.



SHIRE CRUISERS

Safety procedure in flood conditions Observe water level reading on indicator board at the Jock tail Do NOT proceed Proced with caulion Safe to proceed



an Inter

WEAT I HAD




The Huddersfield Broad Sir John Ramsden's Canal











The Huddersfield Narrow

















Upward To 'Slawit'

















And into The Moors


















Marsden The Eastern Summit

















Through Standedge Tunnel

















To Diggle The Western Summit


















Downhill Into Lancashire


















Leaving the Hills & Moors Behind















The Final Stretch















And a little extra The Peak Forest Canal

















And Back











Street American Street and Street Street







Journey's End





VOYAGE SUMMARY

Vessel: Nb 'CORNWALL'

Crew: JOHN, DALE, CHARLES,

Voyage: SOWERBY BRIDGE to ASHTON



Base: SHIRE CRUISERS, SOWERBY BRIDGE

PETER, DAVID, CLIVE & CHARD

Date: 5TH-12TH APRIL 2014

<u>Via:</u>

THE CALDER & HEBBLE, THE HUDDERSFIELD BROAD, THE HUDDERSFIELD NARROW, STANDEDGE TUNNEL, ASHTON,

and PEAK FOREST CANALS.

Total Miles: 63 Total Locks: 129 Total Hours: 42



Campaigning for the use, maintenance, and

restoration of Britain's inland waterways

IPSWICH BRANCH



Huddersfield Canal Society

Ensuring the viability and promotion of the Huddersfield Narrow and Broad Canals as navigable waterways within the overall network in perpetuity.

A 'CB' Souvenir Production—Copyright Reserved.